

HISTORIC BRIDGE #16829 RYE HILL ROAD (CO. RD. 90) SEBASTIAN COUNTY

**CONCRETE CONTINUOUS SLAB** 

**CROSSES - RYE CREEK** 

**DATE OF CONSTRUCTION – 1941** 

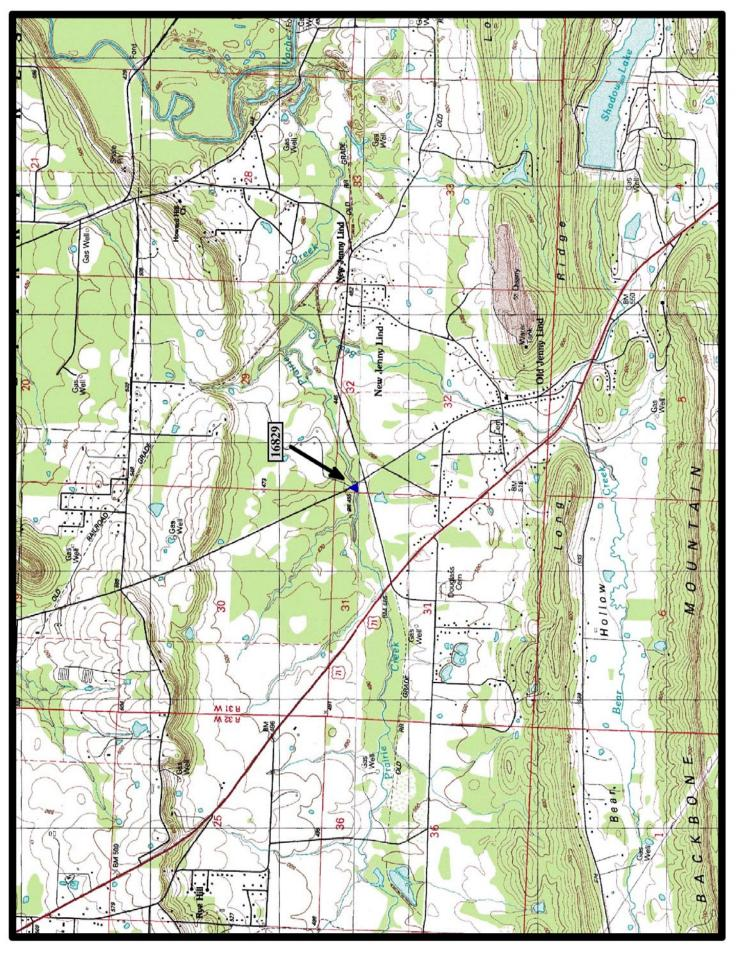
**BUILDER - WORK PROGRESS ADMINISTRATION (WPA)** 

**HISTORIC BRIDGE INVENTORY DATE - 2010** 

SHPO NUMBER -

**HAER NUMBER -**

DATE LISTED ON NATIONAL REGISTER - LAT./LONG. 35:15:01.29, -94:20:01.62





HISTORIC BRIDGE #16836 MILLTOWN ROAD (CO. RD. 209) SEBASTIAN COUNTY

**CONCRETE CONTINUOUS SLAB** 

CROSSES - WASHBURN CREEK

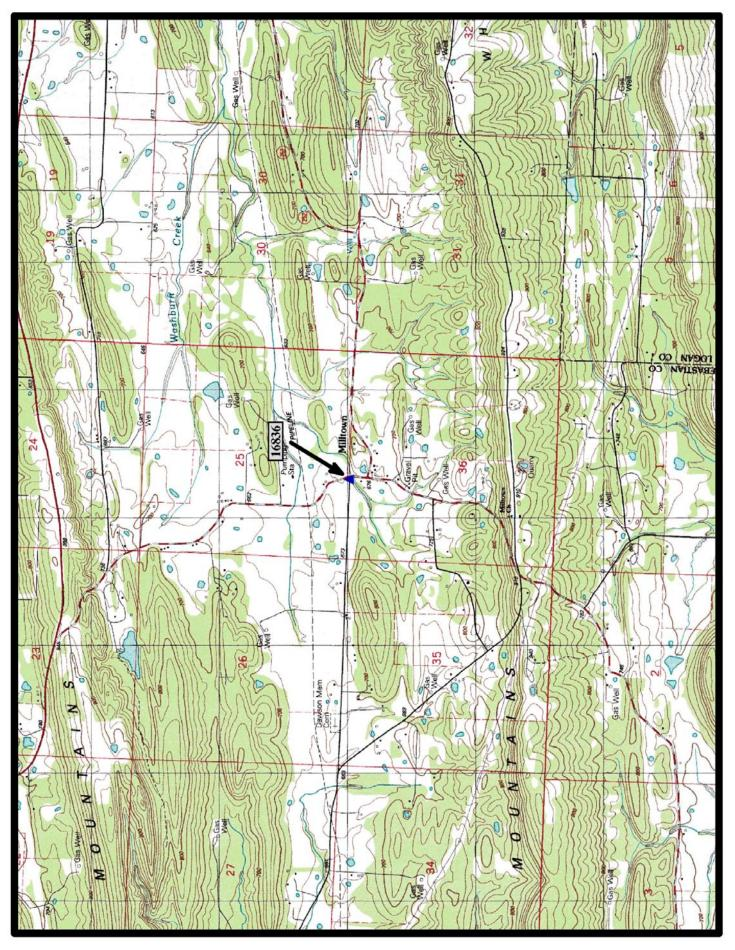
**DATE OF CONSTRUCTION – 1942** 

**BUILDER - WORK PROGRESS ADMINISTRATION (WPA)** 

HISTORIC BRIDGE INVENTORY DATE - 2010 SHPO Number –

HAER NUMBER -

DATE LISTED ON NATIONAL REGISTER - LAT./LONG. 35:09:29.15, -94:08:58.30





HISTORIC BRIDGE #16840 DOYLE THOMAS ROAD (CO. RD. 22) SEBASTIAN COUNTY

CONCRETE CONTINUOUS SLAB

CROSSES - LITTLE WASHBURN CREEK

**DATE OF CONSTRUCTION – 1941** 

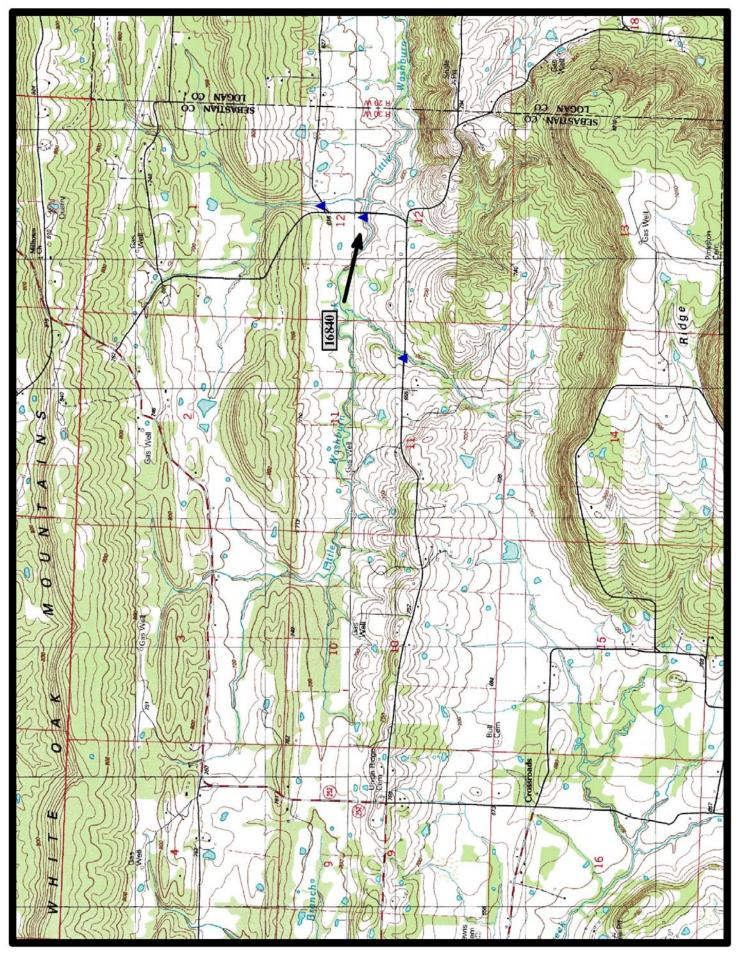
**BUILDER - WORK PROGRESS ADMINISTRATION (WPA)** 

**HISTORIC BRIDGE INVENTORY DATE - 2010** 

SHPO NUMBER -

HAER NUMBER -

DATE LISTED ON NATIONAL REGISTER - LAT./LONG. 35:07:27.96, -94:08:55.76





HISTORIC BRIDGE #16841 BLYTHE ROAD (Co. Rd. 223) SEBASTIAN COUNTY

CONCRETE CONTINUOUS SLAB

CROSSES - WASHBURN CREEK

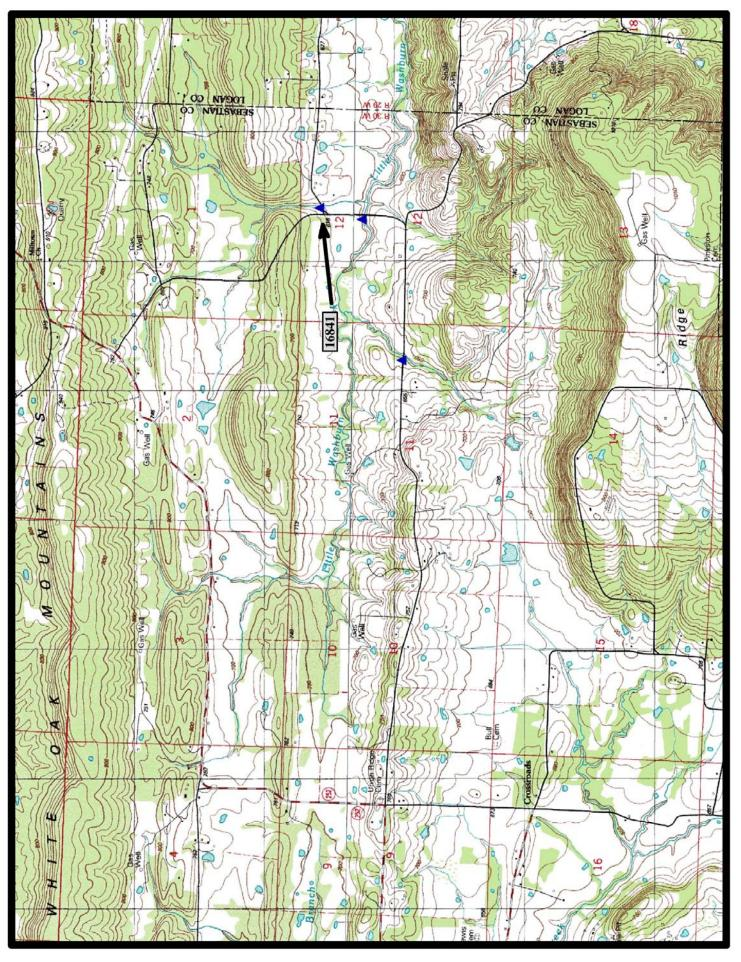
**DATE OF CONSTRUCTION – 1941** 

**BUILDER - WORK PROGRESS ADMINISTRATION (WPA)** 

HISTORIC BRIDGE INVENTORY DATE - 2010 SHPO Number –

HAER NUMBER -

DATE LISTED ON NATIONAL REGISTER - LAT./LONG. 35:07:38.55, -94:08:52.41





HISTORIC BRIDGE #18256 ECHO ROAD (Co. RD. 82) SEBASTIAN COUNTY

**CONCRETE CONTINUOUS SLAB** 

**CROSSES - UNNAMED CREEK** 

**DATE OF CONSTRUCTION – 1941** 

**BUILDER - WORK PROGRESS ADMINISTRATION (WPA)** 

**HISTORIC BRIDGE INVENTORY DATE - 2010** 

SHPO NUMBER -

**HAER NUMBER -**

DATE LISTED ON NATIONAL REGISTER - LAT./LONG. 35:07:17.57, -94:09:38.87

